BLM Plats and Field Notes

How to search the BLM website

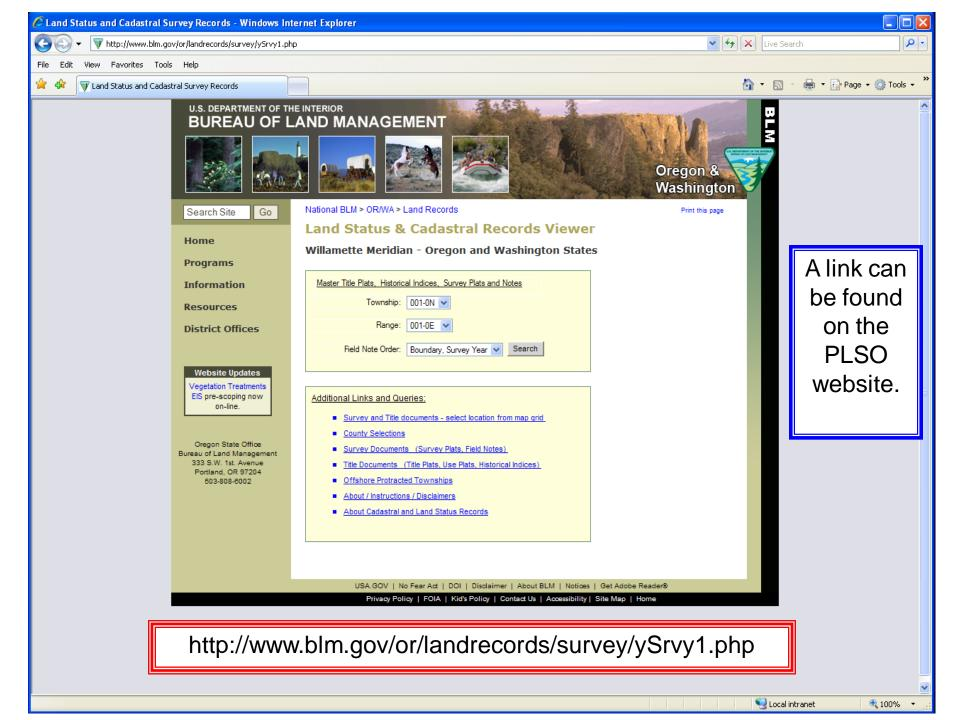
Note:

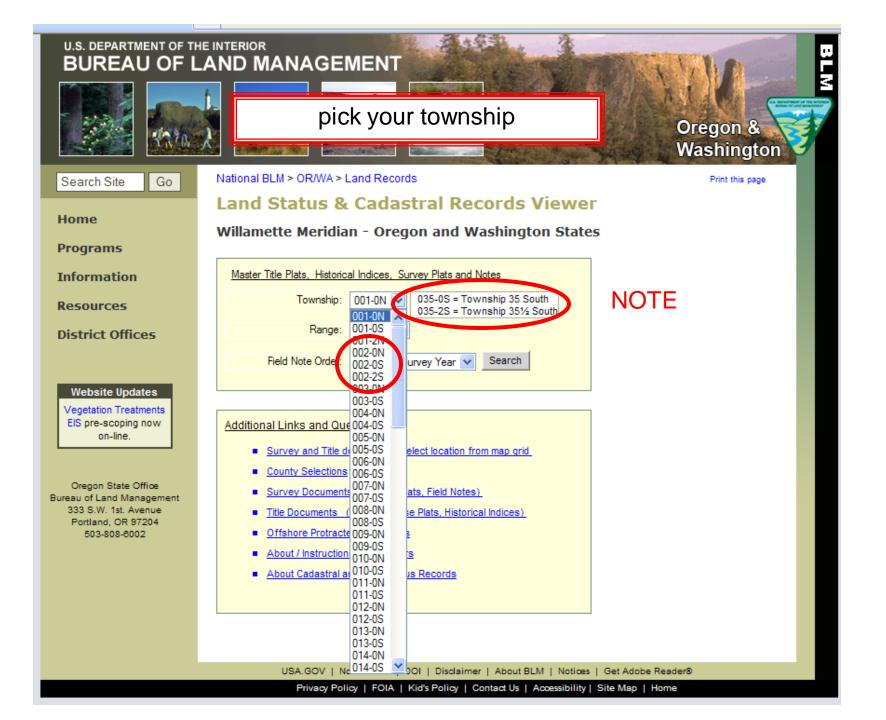
This presentation is specifically intended to be printed out (minus this comment), two slides to a page, and handed out and discussed at a PLSO or LSAW chapter meeting.

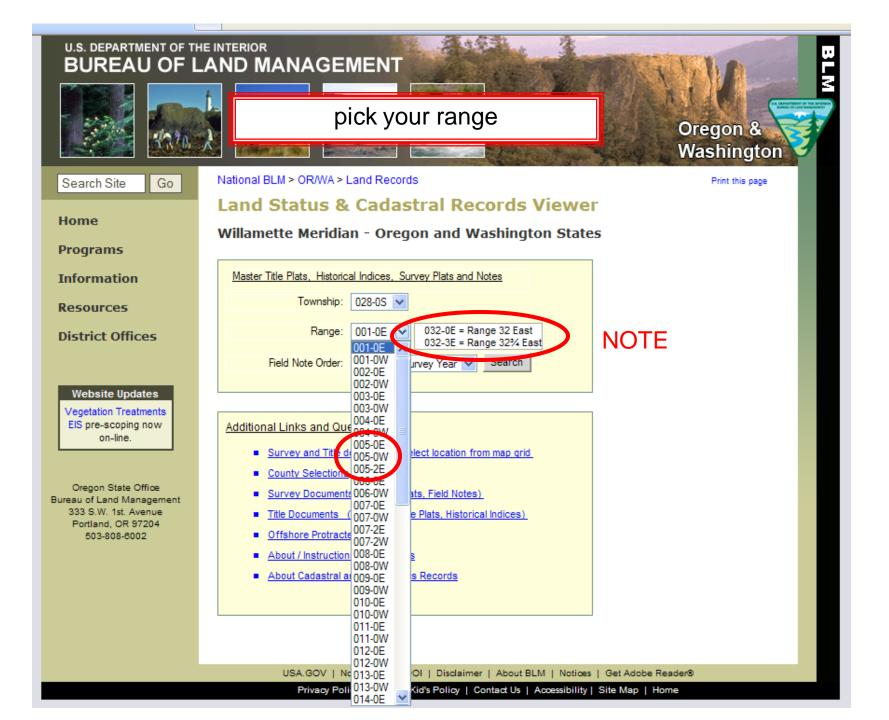
However, the presentation has been animated and is in color, so people with more get-up-and-go can haul out a laptop and projector. Hand-outs are still recommended. Feel free to tweak the presentation, such as adding an introduction and conclusion, to improve it or better meet your chapter's needs.

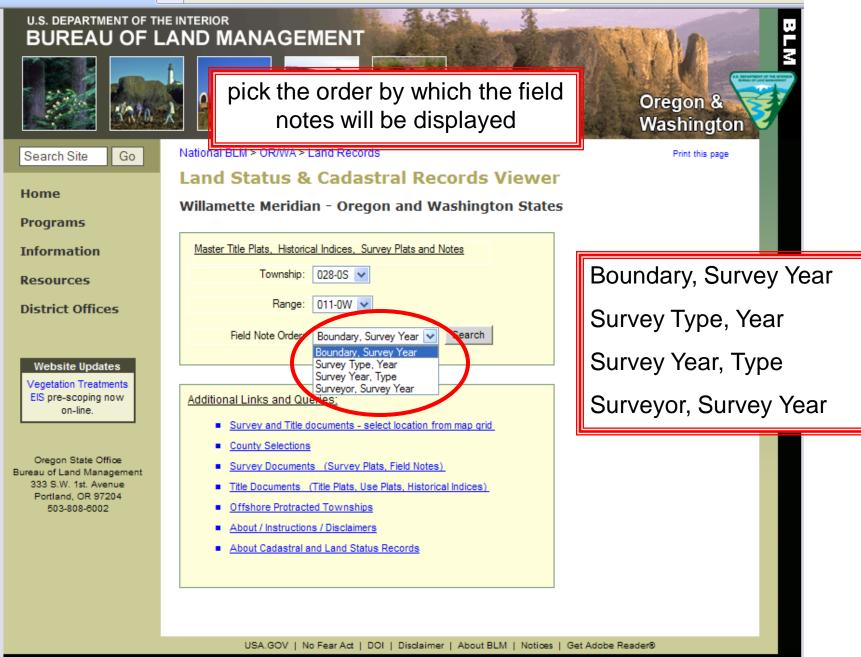
Synopsis

- Accessing the web site
- Three record types
 - Master Title Plats, Use Plats, and Historical Indices
 - Survey Plats
 - Field Note Records
- Field Notes broken down by
 - Year
 - Surveyor
 - Boundary (north, west, subdivision)
 - Type of survey (original, resurvey)
- Each set of Field Notes is in three parts
 - Introduction with index
 - Survey notes
 - Certificate
- Using the index
- Searching the field notes
- Printing



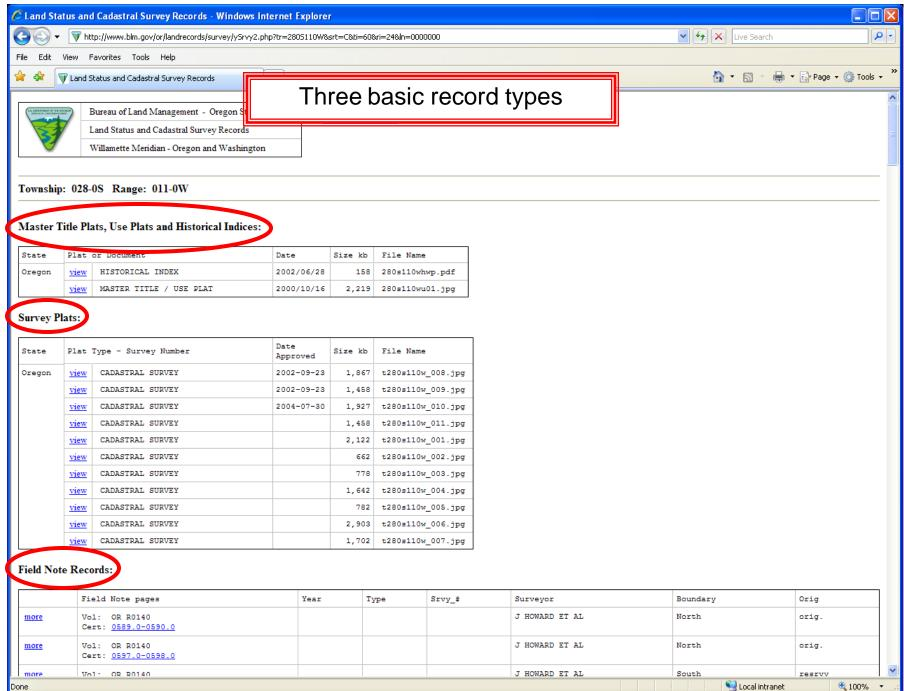






Privacy Policy | FOIA | Kid's Policy | Contact Us | Accessibility | Site Map | Home

U.S. DEPARTMENT OF THE		
	then search	Oregon & Washington
Search Site Go	National BLM > OR/WA > Land Records	Print this page
Home Programs	Land Status & Cadastral Records Viewer Willamette Meridian - Oregon and Washington States	
Information	Master Title Plats, Historical Indices, Survey Plats and Notes	_
Resources	Township: 028-05 🗸	_
District Offices	Range: 011-0W 💌	
Website Updates Vegetation Treatments EIS pre-scoping now on-line. Oregon State Office Bureau of Land Management 333 S.W. 1st. Avenue Portland, OR 97204 503-808-6002	Field Note Order: Survey Year, Type Search Retrieve all Survey and Tit Township/Range Additional Links and Queries: Survey and Title documents - select location from map grid. County Selections Survey Documents (Survey Plats, Field Notes) Title Documents (Title Plats, Use Plats, Historical Indices) Offshore Protracted Townships About / Instructions / Disclaimers About Cadastral and Land Status Records	le documents in a
	USA.GOV No Fear Act DOI Disclaimer About BLM Notices Get A Privacy Policy FOIA Kid's Policy Contact Us Accessibility Site M	



Township: 028-0S Range: 011-0W

Master Title Plats, Use Plats and Historical Indices:

State	Plat	or Document	Date	Size kb	File Name
Oregon	view	HISTORICAL INDEX	2002/06/28	158	280s110whwp.pdf
	view	MASTER TITLE / USE PLAT	2000/10/16	2,219	280s110wu01.jpg

Survey Plats:

State Plat Type - Survey Number	Date Size kb F	file Name
---------------------------------	----------------	-----------

Use of the historical index and master title/use plat are beyond the scope of this training.

Historical Index

💾 || 👍 💠 📘 / 13 || 🖲 🖲 64.4% 🕶 || 🖶 💽 || Find

Page No. 1 of 13

Last revised: 6/28/2002

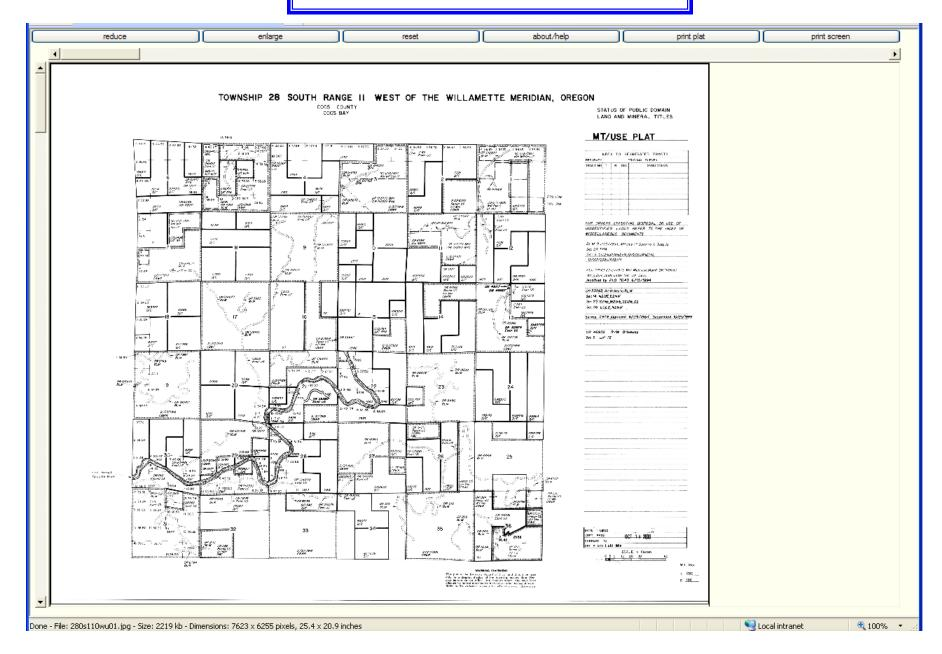
TOWNSHIP 28 SOUTH RANGE 11 WEST OF THE WILLAMETTE MERIDIAN, OREGON

							,				SU	UBDIVI			1				Serial Number or		
SECS	NE	NE 1/		F NF	NW		SEI	NE IN	SW 1/4 IW 50	4 wis	SE N	S NE INV	E 1/4 V SV	N SE	Lots For orders effecti	Other Description	Acres	Kind of Entry or Purpose classification, minerals, water, and/or other p	Order Number	Action Date	Remarks er to Mise. Document Index
16											~ 11				- Tororders eneco	All	and working with or	assincation, minerals, water, and/or other	auto parposes, arta ma	ion deades, rea	e to Mise. Document muex
	-	-	-	-		-	_	+	-	+	-	-	+	+							
36	-	_	_	-		-	_	-	_	+	-	-	-	-		All		SG	Act of Cong	02/14/1859	Title to State to vest on approval of Survey, Subj to prior rights
1	_	_	X	-		Х	-	_		_	X		(X								
3	_		X)	<		х	х	Х	x	X	X	XX	(X	< X	(1,2						
5			X)	<		х	х	х	x	X	X	XX	(X	< X	(1-4						
7	х	х	x	< X			х	х			x	х	c x	< X	1-4						
9																All					
11																All					
13																All					
15	х	x	x	< X	x	х	х					x x	(X	< x	c						
17								+		+						All					
19	x	х	X)	< x	\square	+	х	х			x	x v	(X	< x	(14						
21	x	x	^ /	-	x	x	^	^	-	+	^	^ ^	+								
	^	^	-	-	^	^	_	+	-	+		+	-	1^	3-3						
23	-	_		-		_	_	_	_	+	_		-	-		All					
25	-	_		-		\rightarrow				+						All					
27	_	_				_				_						All					
29	\downarrow	_	X)	-	х	Х	-		х				Х	<	1-10						
31	х	х	X	< X		х	х				X	XX	< X	< X	(1-4						
33																Ali					
35																All; 27S 11W	10919.60	Mil WRG Pat	3	11/08/1876	Partially Recon 02/27/1919
21									х						1,2	28S 12W	71.81	Mil WRG Pat	4	02/17/1877	Partially Recon 02/27/1919, See GLO Ltrs 06/17/1925, 09/16/1925, 01/21/1 03/11/1926
4						х		х	х						4		158.23	HE	R 2829	03/12/1877	Canc 07/02/1879
20)	<							1	х	х	<	2		154.54	HE	R 2938	10/10/1877	Cano 02/03/1882
8				х	х	х	х										160.00	HE	R 3124	10/09/1878	Canc 06/06/1883
6	1)	<											1		81.32	HE	R 3151	12/03/1878	Canc 12/05/1881
12	+		x		\square			х			х)	(160.00	HE Pat	997	12/13/1878	
4	+)	<		+	+					XX	-				120.00	HE	R 3343	10/10/1879	Canc 05/17/1886
12	+)	-	\square	+	+	+		+		x		< x	c		160.00	HE Pat	1062	03/30/1882	
22	+		Í		$\left \right $	+	+	+		+	-	~	1^		1-4		124.87	HE Pat	1062	03/30/1882	
	+	-	-	-	$\left \right $	+	+	+		+	x	-	-	+							
30	+	-		-		+	-	-		-			-	-	7-10		133.93	HE Pat	1115	03/30/1882	
30	-	-	Х	-			-	_		+	1	х			5,6		148.28	HE Pat	1397	03/30/1882	
30		х		Х			Х								4		140.47	HE Pat	1401	03/30/1882	

Done

Ø

Master Title/Use Plat

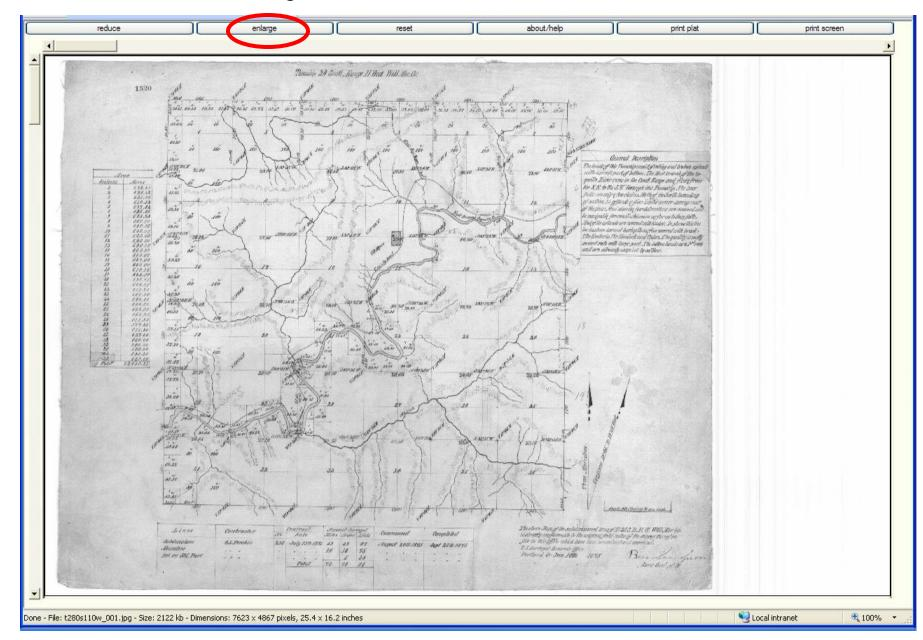


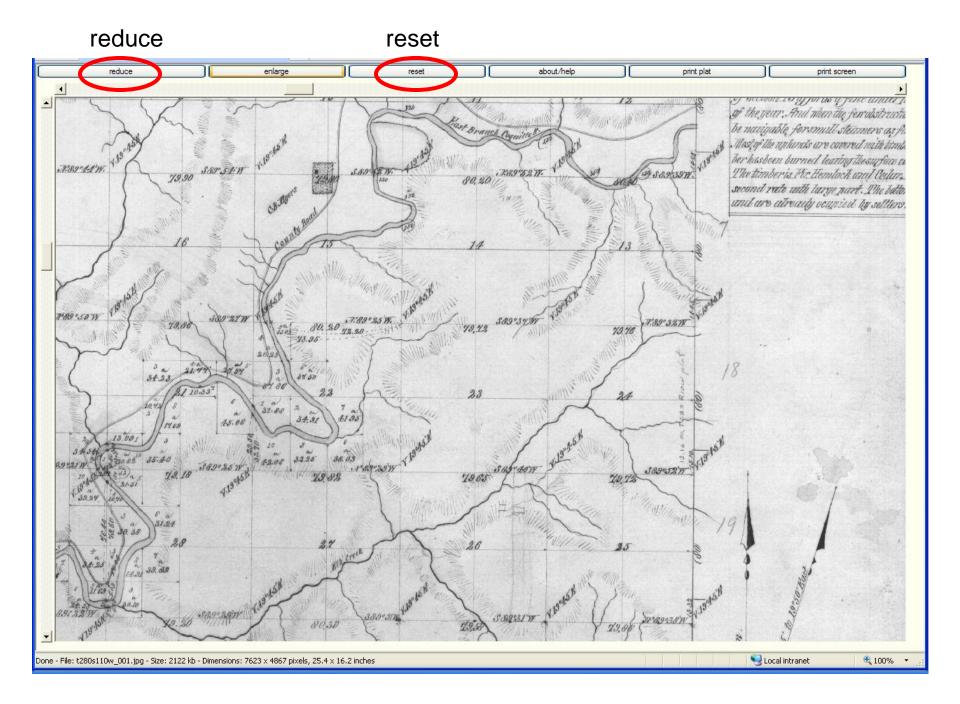
State	Plat 3	Type - Survey Number	Date Approved	Size kb	File Name
Oregon	view	CADASTRAL SURVEY	2002-09-23	1,867	t280s110;_008.j
	view	CADASTRAL SURVEY	2002-09-23	1,458	t280s110w_009.j
	view	CADASTRAL SURVEY	2004-07-30	1,927	t280s1.0w_010.j
	view	CADASTRAL SURVEY		1,458	t280s110w_011.j
	view	CADASTRAL SURVEY		2,122	t280s110w_001.j
	view	CADASTRAL SURVEY		662	t280s.10w_002.j
	view	CADASTRAL SURVEY		778	t280s:10w_003.j
	view	CADASTRAL SURVEY		1,642	t280s110w_004.j
	view	CADASTRAL SURVEY		782	t280s1.0w_005.j
	view	CADASTRAL SURVEY		2,903	t280s110w_006.j;
	view	CADASTRAL SURVEY		1,702	t280s110t 007.7

001 is the oldest plat, 002 the next oldest, etc. -- USUALLY

not listed in order

enlarge





Fie	eld Note Records						type of	
Field Not	ield Note Records:		year		surveyor	boundary	survey	
	Field Note pages	Year	Туре	Srvy_#	Surveyor	Boundary	Orig	
more	Vol: OR R0140 Cert: <u>0589.0-0590.0</u>	\smile			HOWARD ET AL	in th	oria	
more	Vol: OR R0140 Cert: <u>0597.0-0598.0</u>				J HOWARD ET AL	North	orig.	
more	Vol: OR R0140 Cert: <u>0589.0-0590.0</u>				J HOWARD ET AL	South	resrvy	
more	Vol: OR R0140 Cert: <u>0597.0-0598.0</u>				J HOWARD ET AL	South	resrvy	
more	Vol: OR R0140 Cert: <u>0589.0-0590.0</u>				J HOWARD ET AL	West	orig.	
more	Vol: OR R0140 Cert: <u>0597.0-0598.0</u>				J HOWARD ET AL	West	orig.	
more	Vol: OR R0140 Cert: <u>0597.0-0598.0</u>				J HOWARD ET AL	Subdiv.	orig.	
more	Vol: OR R0140 Intr: 0001.0-0005.0 Srvy: 0024.0-0028.0 Cert: 0049.A-0049.A	1874			J HOWARD ET AL	North	orig.	
more	Vol: OR R0140 Intr: 0030.0-0030.0 Srvy: 0032.0-0049.0 Cert: 0049.A-0049.A	1874			J HOWARD ET AL	North	orig.	
more	Vol: OR R0140 Intr: 0001.0-0005.0 Srvy: 0008.0-0011.0 Cert: 0049.A-0049.A	1874			J HOWARD ET AL	South	resrvy	
more	Vol: OR R0140 Intr: 0001.0-0005.0 Srvy: 0008.0-0028.0 Cert: 0049.A-0049.A	1874			J HOWARD ET AL	West	orig.	
more	Vol: OR R0156 Intr: <u>0180.A-0182.0</u> Srvy: <u>0246.0-0259.0</u> Cert: <u>0260.0-0261.0</u>	1875				Subdiv.	orig.	
more	Vol: OR R0156 Intr: <u>0123.0-0124.0</u> Srvy: <u>0126.0-0127.0</u> Cert: <u>0137.0-0139.0</u>	1875			G PERSHIN	North	orig.	
more	Vol: OR R0156	1875			G PERSHIN	North	orig.	

year		surveyor	boundary	type of survey
Year Type	Srvy_#	Surveyor	Boundary	Orig
		J HOWARD ET AL	North	orig.
		J HOWARD ET AL	North	orig.
in more detail)	J HOWARD ET AL	South	resrvy
		J HOWARD ET AL	South	resrvy
		J HOWARD ET AL	West	orig.
		J HOWARD ET AL	West	orig.
		J HOWARD ET AL	Subdiv.	orig.
1874		J HOWARD ET A	L Subdivision	orig.
1874		J HOWARD ET AL	North	orig.
			North	original
1874		J HOWARD ET AL	South	resrvy
			South	resurvey
107/		ד שמעשמה די אד	West	oria

field notes are divided in sections

	GELU: <u>005710 005010</u>		
more	Vol: OR R0140 Cert: <u>0597.0-0598.0</u>		J HOWARD ET AL
<u>more</u>	Vol: OR R0140 Intr: 0001.0-0005.0 Srvy: 0024.0-0028.0 Cert: 0049.A-0049.A	1874	J HOWARD ET AL
<u>more</u>	Vol: OR R0140 Intr: 0030.0-0030.0 Srvy: 0032.0-0049.0 Cert: 0049.A-0049.A	1874	J HOWARD ET AL
<u>more</u>	Vol: OR R0140 Intr: 0001.0-0005.0 Srvy: 0008.0-0011.0 Cert: 0049.A-0049.A	1874	J HOWARD ET AL
<u>more</u>	Vol: OR R0140 Intr: 0001.0-0005.0 Srvy: 0008.0-0028.0 Cert: 0049.A-0049.A	1874	J HOWARD ET AL

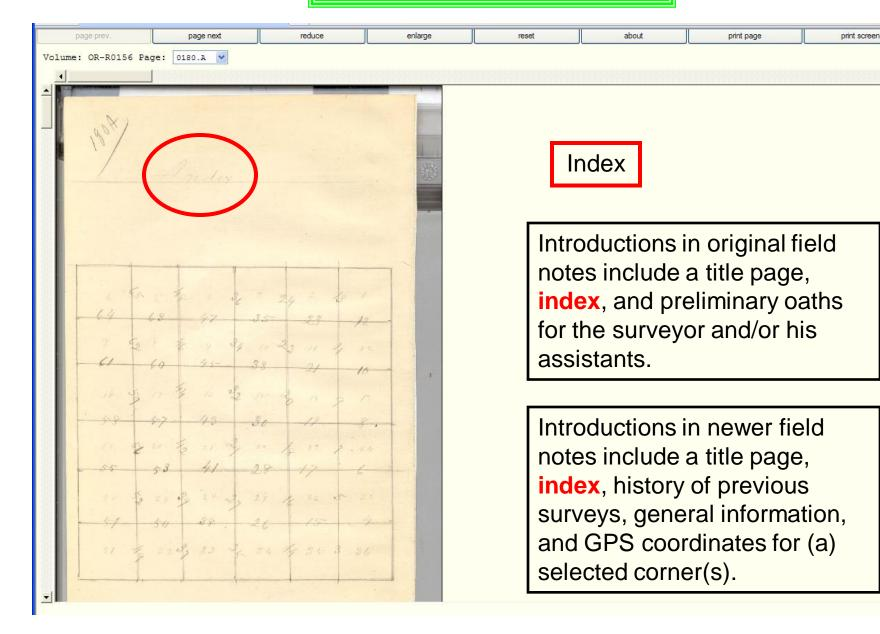
Introduction

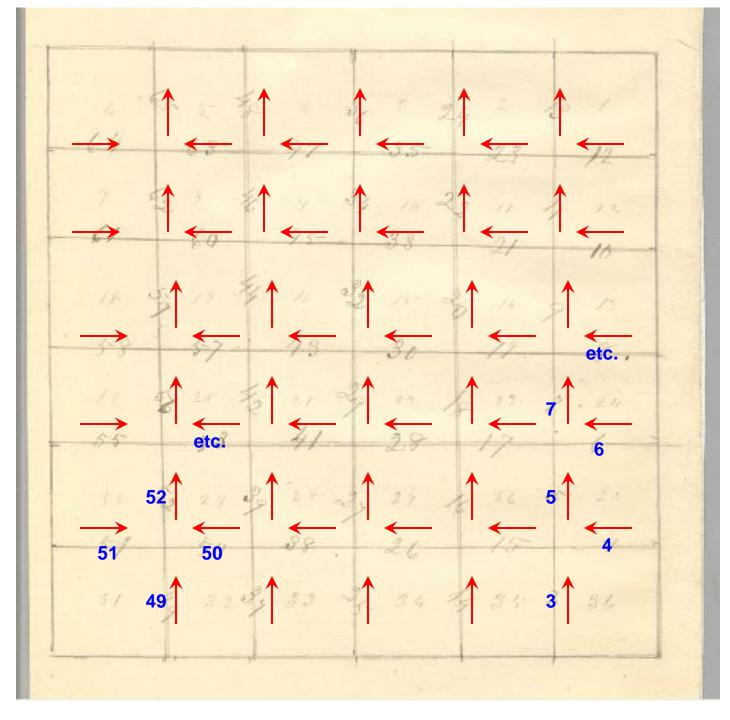
Survey

Certificate

Introduction	reduce	enlarge	reset			
page prev. pa Volume: OR-R0140 Page: 0030	ige next reduce	Fi	reset t to screen width t to screen height tual size (1:1) ck to pan/zoom	about	print page	print screen
	30 Hield no	tes of	the c	Fit t Actua	reset o screen wi o screen he l size (1:1 to pan/zoom	ight)
	South bor South of	undar the o	1.1	oronst line, of	1 Pang	
	11 West of by Jame	0		amette unde	1	
<u>-</u>	Contract	of M	mes,	Horvar	el an	d.



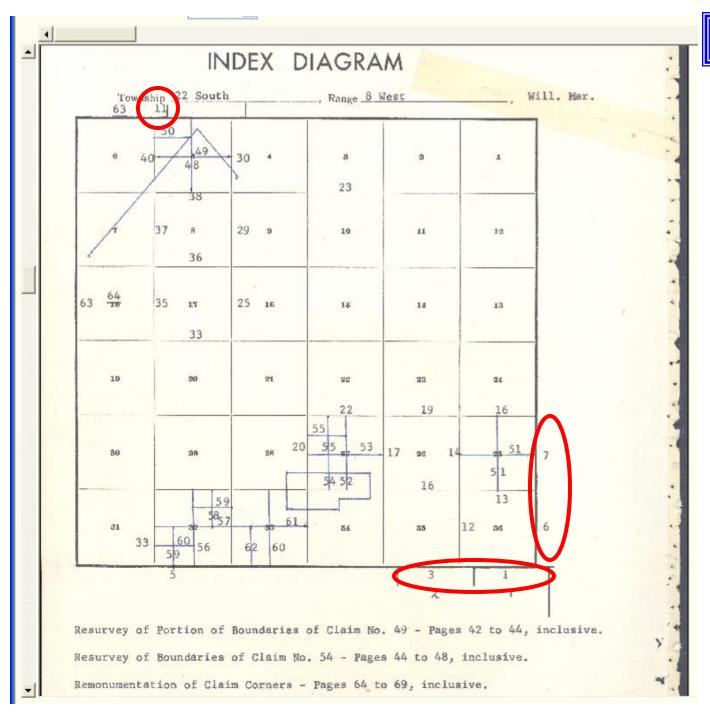




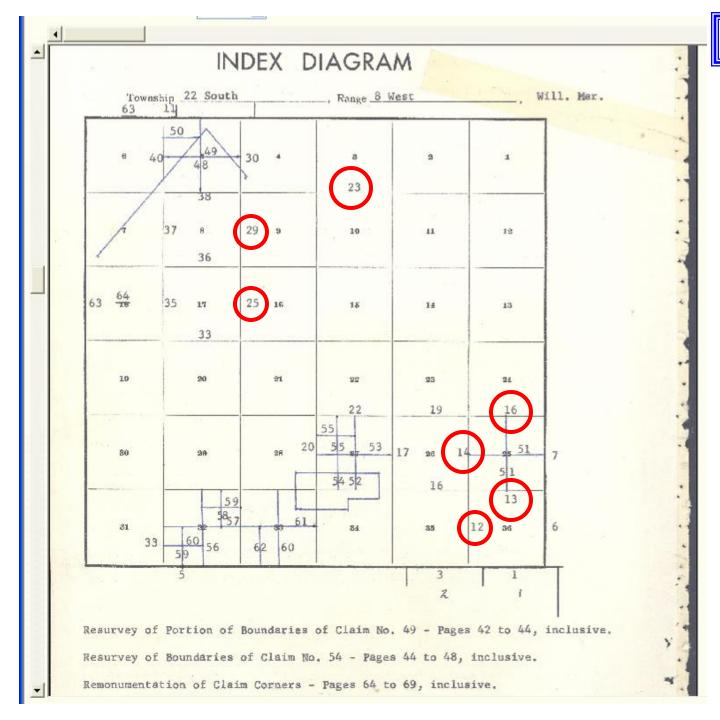
Note standard order of running lines

Note page number for each mile run

Make note of the page numbers you need!

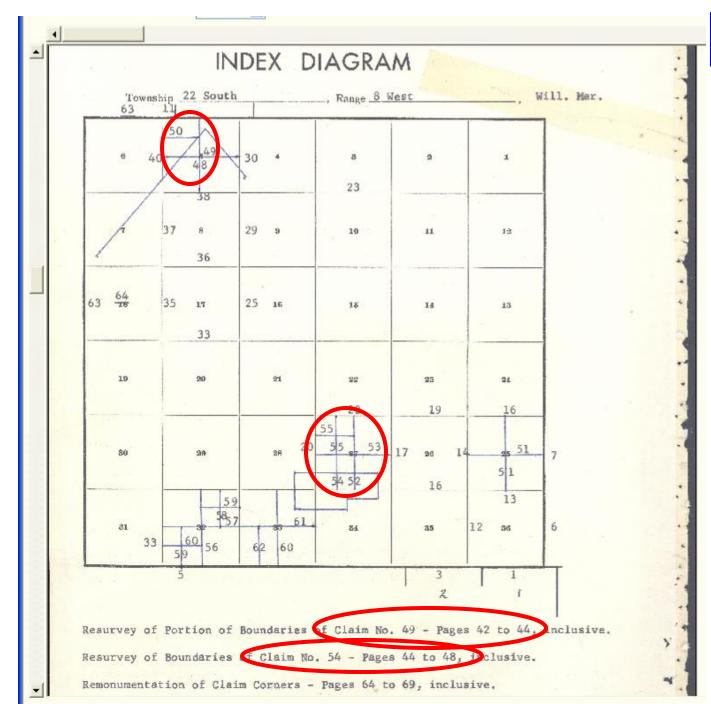


Note township boundaries came first.



Note township boundaries came first.

Then section exteriors.

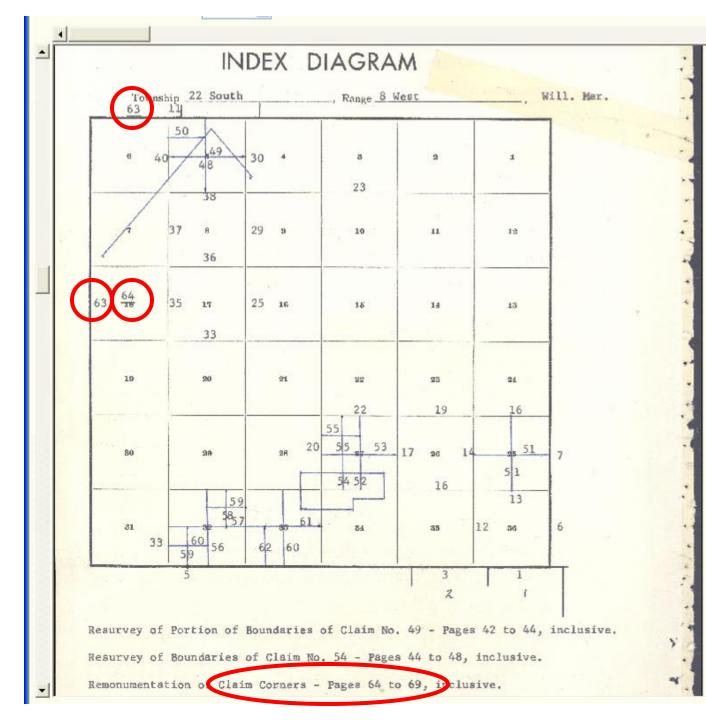


Note township boundaries came first.

Then section exteriors.

Then subdivision of sections, numerically by section, with DLCs mixed in.

These days, DLCs are described separately, before section subdivision.



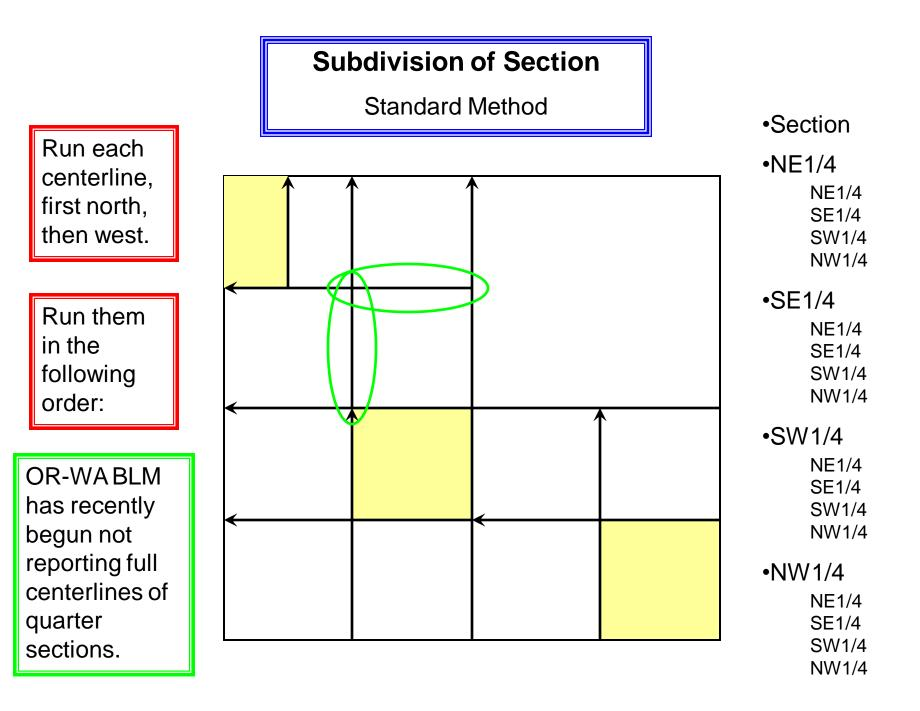
Note township boundaries came first.

Then section exteriors.

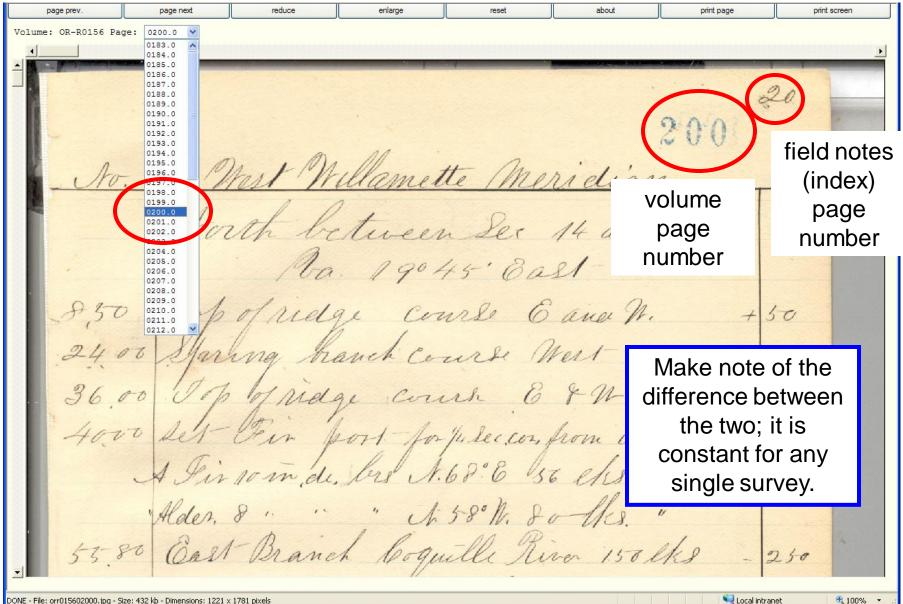
Then subdivision of sections, numerically by section, with DLCs mixed in.

These days, DLCs are described separately, before section subdivision.

Finally, corner rehabilitation.







page page other ways to move between next prev. field note pages page next print page print screen K0156 Page: 0200.0 20 200 No. 11 West Willamette Meridian North between Ses 14 and 15 Na. 19045' Bast Opposidge course & and W. \$50 50 anna hanch course West 2400 ridge couch & & M. in port for 14 sec. con from which. 4000 A Pir 10 m. de bis A.68°E 56 elis dist Alder. 8 " " " A: 58° M. 80 Mrs. " 53-80 East Branch boquille River 150 lks 250



page prev.	page next	reduce	enlarge	reset	about	print page	print screen
Volume: OR-R0156 P	Page: 0261.0 💌						
of the of of forv. Vill B. Persta tract . having the ste nation and	Vegoing for Subdibision Mer, Orego Mer, Depu Nº 238, be g been crit cessary a	al and h south, Ran w, execute ty Surveys aring date ticdley exan orrections ticdley exan orrections the said	rals Office, Creytor ary 10th 18 % Whe survey beander lives ge 11 Nest, d by George Junder co Junder co Junder co Junder co Junder co Junder co Junder co Junder co Sent of Org	ru- 15, d -	d sur sur and	cludes a ger escription of vey, signatur veyor(s), axe chainmen, a approval dat	the res of emen, and the
DONE - File: orr015602610.jpg -	- Size: 409 kb - Dimensions: 1221	x 1908 pixels				🔍 Local intran	et 🔍 100% 👻

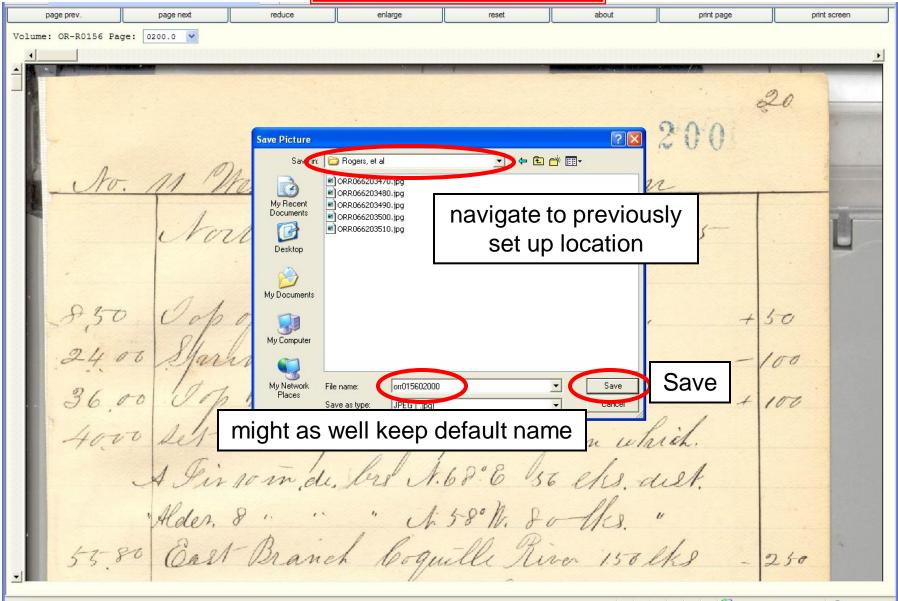
Printing print print page screen page prev. page next reduce enlarge reset about print page print screen Volume: OR-R0156 Page: 0200.0 Y 20 200 These don't work properly No. 11 Mast Will for me. and 1 Soooo . . . 19045'80 Och of ridge course 6 and W. 0 50 ng hanch course West 10 edge couch & & M. 100 port for Juleccor, from which. 4000 A Fir 10 m. de, brs 56 chs dist 1.62.6 " " 1.58° h. 80 - 1/18 Alder. 8 "

Printing,	Plan	В
-----------	------	---

😂 Gould, et al			
File Edit View Favorites Tools Help			A
🌀 Back 🝷 🕥 🕤 🏂 🔎 Search	Folders .		
Address 🗁 U:\plats & notes online\23-6\notes	\Gould, et al		💌 🄁 Go
Folders	× Name 🔺	Size Type	Date Modified 🔥
🗉 🚞 eforms	📉 🖻 orr057000310.jpg	965 KB JPG File	2/6/2008 9:16 AM
	🧮 💌 orr057000320.jpg	606 KB JPG File	2/6/2008 9:16 AM
	💌 orr057000330.jpg	2,166 KB JPG File	2/6/2008 9:17 AM 🔤
🗉 🧰 field notes 1999	💌 orr057000340.jpg	1,839 KB JPG File	2/6/2008 9:17 AM 🦷
🗉 🦲 field notes 2000	err057000350.jpg	1,136 KB JPG File	2/6/2008 9:18 AM
🗉 <u> </u>	en orr057000360.jpg	1,299 KB JPG File	2/6/2008 9:18 AM
🗉 <u> </u>	en orr057000370.jpg	1,269 KB JPG File	2/6/2008 9:18 AM
🗉 🛅 field notes 2003	en orr057000380.jpg	1,229 KB JPG File	2/6/2008 9:19 AM
🖽 🧰 plats 2001	en orr057000390.jpg	1,240 KB JPG File	2/6/2008 9:19 AM
🗄 🚞 plate 2002	orr057000400.jpg	1,250 KB JPG File	2/6/2008 9:19 AM
🕑 🧰 plats 2003	err057000410.jpg	1,202 KB JPG File	2/6/2008 9:19 AM
🖃 🚞 plats & notes online	orr057000420.jpg	1,370 KB JPG File	2/6/2008 9:19 AM
🖃 🚞 23-6	err057000430.jpg	1,313 KB JPG File	2/6/2008 9:20 AM
🖃 🚞 notes		1,364 KB JPG File	2/6/2008 9:20 AM
🚞 Gould, et al	set up suitable	1,489 KB JPG File	2/6/2008 9:21 AM
🚞 McQuinn		1,349 KB JPG File	2/6/2008 9:21 AM
🚞 Rogers, et al	temporary file	1,320 KB JPG File	2/6/2008 9:22 AM
🚞 plats	orros70004800.jpg	1,462 KB JPG File	2/6/2008 9:22 AM
C potes	err057000490.jpg	1,164 KB JPG File	2/6/2008 9:22 AM
🛅 plats	err057000500.jpg	1,247 KB JPG File	2/6/2008 9:22 AM
🗉 🚞 PLSO minutes	orr057000510.jpg	1,244 KB JPG File	2/6/2008 9:23 AM
표 🚞 weeklies 98-99	err057000520.jpg	1,261 KB JPG File	2/6/2008 9:23 AM
표 🚞 weeklies 99-00	err057000530.jpg	1,360 KB JPG File	2/6/2008 9:23 AM
표 🚞 weeklies 2000-01	err057000540.jpg	1,275 KB JPG File	2/6/2008 9:23 AM
표 🚞 weeklies 2001	orr057000550.jpg	1,281 KB JPG File	2/6/2008 9:24 AM
🗉 🛅 weeklies 2002	✓ I orr057000560.jpg	1,278 KB JPG File	2/6/2008 9:24 AM 🗸
	> <	III	>

page prev. page next reduce	Plan B, continued	out print page	print screen
ume: OR-R0156 Page: 0200.0 💌			
No. 11 Mast	Willamette Merie	200	0
And right click	ht tween Ser 14 ck 1904 Open Link Open Link in New Vindow Save Target As		
4000 set Fin	hauch Con E-mail Picture Print Picture Go to My Pictures Set as Background Cut Copy Copy Copy Shortcut Paste	n which. + 10	
	i. in A. 58° W. 80 - 1 inch boguille River		50
File: orr015602000.jpg - Size: 432 kb - Dimensions: 1221 × 1781 pixels	<i></i>	Q Local intranet	a 100%

Plan B, continued



	Plan B, continue	d	
McQuinn	P		
File Edit View Favorites Tools Help			
🚱 Back 🝷 🕥 👻 🏂 Search	Folders		
ddress 🛅 U:\plats & notes online\23-6\notes\N	lcQuinn		💌 🄁 Go
olders	× Name 🔺	Size Type	Date Modified
🗉 🚞 eforms	Preview	305 KB JPG File	2/6/2008 9:12 AM
🗉 🫅 examples	orr0289 Print	320 KB JPG File	2/6/2008 9:12 AM
🗉 🧰 field notes 1998	erit Edit	426 KB JPG File	2/6/2008 9:13 AM
🗉 🫅 field notes 1999	orr0289	303 KB JPG File	2/6/2008 9:13 AM
🗄 🦰 Baldan tan 2000	Scan for Viruses	360 KB JPG File	2/6/2008 8:55 AM
Open With	0289 Make Available Offline	406 KB JPG File	2/6/2008 8:55 AM
			9/6/2008 8:58 AM
•	520	Windows Picture and Fax View	er 6/2008 8:58 AM
something that a	DDENS 0289 Send To	Paint	008 8:58 AM
Ū	0289	Windows Pictu	Jre ^{1008 8:58 AM}
.jpg files	0289 Cut		008 8:58 AM
plats & notes online	Copy	and Fax View	er :008 8:58 AM
🖃 🧰 23-6	orr0289 Create Shortcut	L .	:008 8:58 AM
🖃 🧰 notes	orr0289 Delete	(for example)	:008 8:58 AM
🗀 Gould, et al	orr0289 Rename		/ :008 8:58 AM
C McQuinn	orr0289	350 KB JPG File	2/6/2008 8:59 AM
🛅 Rogers, et al	Properties	400 KB JPG File	2/6/2008 8:59 AM
🚞 plats	🛋 orr028902630.jpg	379 KB JPG File	2/6/2008 8:59 AM
inotes	🔹 orr028902640.jpg	442 KB JPG File	2/6/2008 8:59 AM
Diats	err028902650.jpg	296 KB JPG File	2/6/2008 8:59 AM
E C PLSO minutes	📄 orr028902660.jpg	409 KB JPG File	2/6/2008 8:59 AM
	🗾 📄 orr028902670.jpg	381 KB JPG File	2/6/2008 8:59 AM
■ □ weeklies 99-00	💌 orr028902680.jpg	347 KB JPG File	2/6/2008 8:59 AM
■ → weekles >> 00 ■ → weekles 2000-01	orr028902690.jpg	394 KB JPG File	2/6/2008 9:00 AM
■ → weekles 2000 01 ■ → weekles 2001	orr028902700.jpg	257 KB JPG File	2/6/2008 9:00 AM
	🗸 💽 orr028902710.jpg	358 KB JPG File	2/6/2008 9:00 AM
	2 4		1

🍒 orr028902520.jpg - Windows Picture and Fax Viewer Plan B, continued 2 R. 6 W. 252 Jubdivision of T. 23 J Willamette Meridian, Orega North between See 25+26 Var 19 30 6. Through heavy Tun by 10.00 a ridge course A 70" & + 700 22.30 a fir 20 in dean 3218 " " 441 " 411.119 Set cedas port 3 ft long 3 in Aquard 24 in in the ground for 1/4 Seccorner marked 14 in W. face from which a Fir 8 in dean been Nº110 W. 94 lh dist marked 1/4 J.B.J. a fir 14 in draw bear Carl 77 lk dert marked 1/4 J. B.J. 47.30 a fir 40 in deans 51.00 a brook 1 Chy wide course W. 80.00 Set ceday part 4 ft long 4ing Aquare 24 min an ground. for come to Sees 23+24 print - 25× 26 marked . 1. 23 9 9 24 an NO ROW J 25 m JE 0 0 🖾 🖶 📮 🔎 🔎 💁 🛋 🛛 K 👼 🖡

🛋 orr028902520.jpg - Windows Picture and Fax Viewer Plan B, continued 2 J_R. 6 W. 252 🝓 Photo Printing Wizard Meridian, Oregun **Picture Selection** Pictures with check marks will be printed. To print all pictures, click Select All. Tweeno Sees 25+26 1 ~ 4 av 19 30 \$ reary Jun by une A 70" & + 700 diano ~ **V** 1 out 3 ft long 3 in un in the ground Clear All Select All and from which dean been N/10 Next > Cancel 94 ly dest marked 1/4 J.B.J. a fir 14 in draw bear Gard 77 lby dert marked 1/4 J B.J. 47.30 a fir 40 un deans select all 51.00 a brook 1 Chy wide course W. 80.00 Set cedas port 4 fo long 4in Aquare 24 min an ground. for come to Sees 23+24 - 25x 26 marked .J. 23 9 9 24 an NO R GW J 25 m JE 0 0 🖾 🐳 🐺 🔎 🔎 🔺 🔺 🗙 🐻 😿 🥝